Whitetail Wanderings: Geospatial Tech and Aerial Deer Surveys in Farmington Hills


> Matt Malone, GIS Coordinator City of Farmington Hills, Michigan

> > **IMAGIN** Conference

2022

OUTLINE

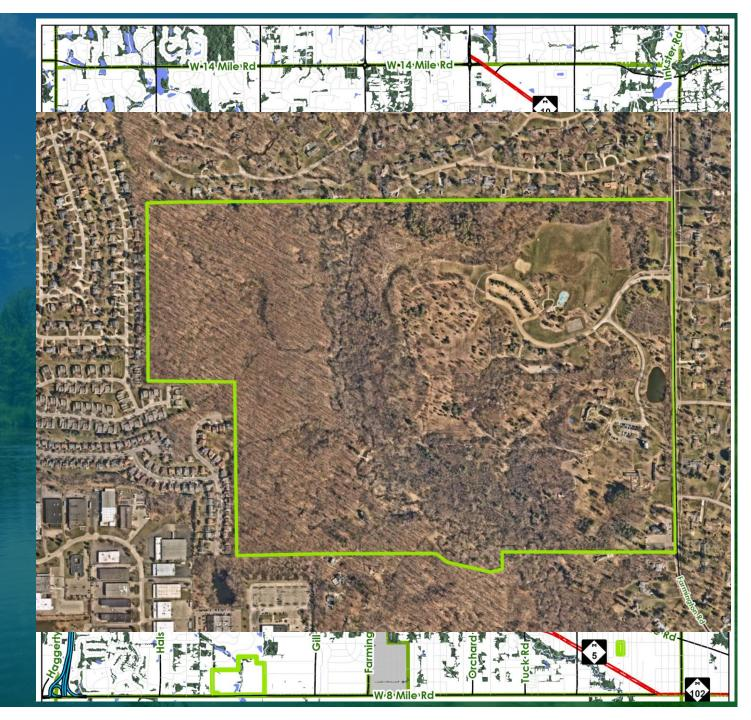
Overview of city and deer concerns
Aerial deer surveys
Geospatial apps and data collection
Mapping the deer population
Future directions for deer management



DEER CONCERNS IN FARMINGTON HILLS

FARMINGTON HILLS OVERVIEW

- Second largest city in Oakland County and 11th in Michigan
- Population: 83,986 (2020)
- Several major roads crisscross the city
- Rouge River
- Three major parks and two golf courses



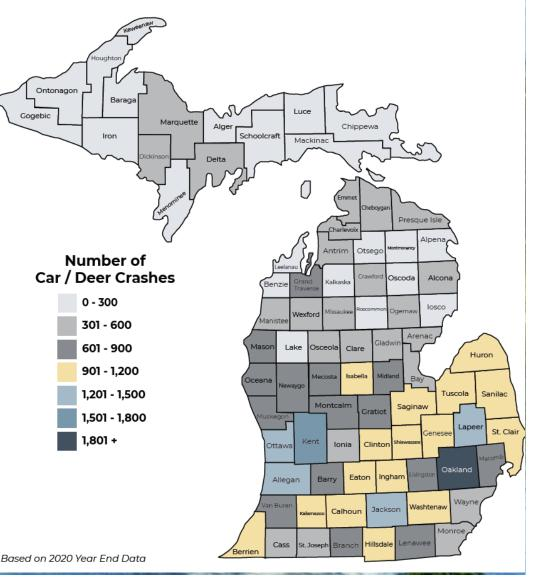




A PROUD tradition of SERVICE through EXCELLENCE, INTEGRITY, and COURTESY.

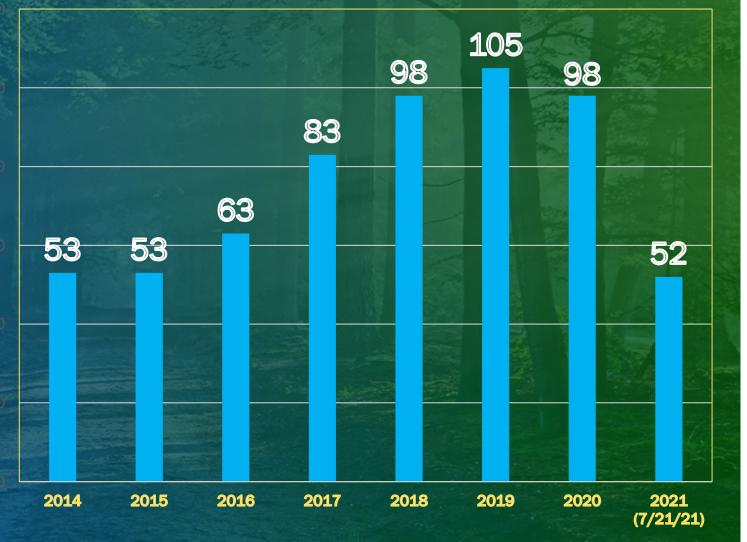
DEER CONCERNS ARISE

City meets with DNR in April 2015 regarding deer issues
Deer Information Log for residents created -over 200 calls and emails
Primary concerns: Deer population; landscape destruction; ticks/lyme disease; personal and pet safety
Feeding ban ordinance adopted in 2017



Deer/Vehicle Crash Data in Farmington Hills

DEER REMOVED BY DPW



AERIAL DEER SURVEYS

IMAGIN 2022


100

THE FIRST SURVEYS-SPRING 2016

McMahon Helicopters out of Canton Township-4 occupants including pilot
Flight heights at ~200 feet at 25 MPH
DNR wildlife specialist on-board
Leaf off, snow covered ground a necessity for spotting







SUBSEQUENT AERIAL SURVEYS

 Winter flights in 2016-2019 and 2021-2022

 Flight and study area expanded to include partnership with City of Southfield in 2018





DATA COLLECTION: FROM OPEN SOURCE TO QUICK CAPTURE

DECIDING ON APPS AND METHODS

- Phone-based location services or standalone GPS?
- Smartphone OS changes and advancements = good thing
- Battery life during GPS use
- What if phone dies during collection?



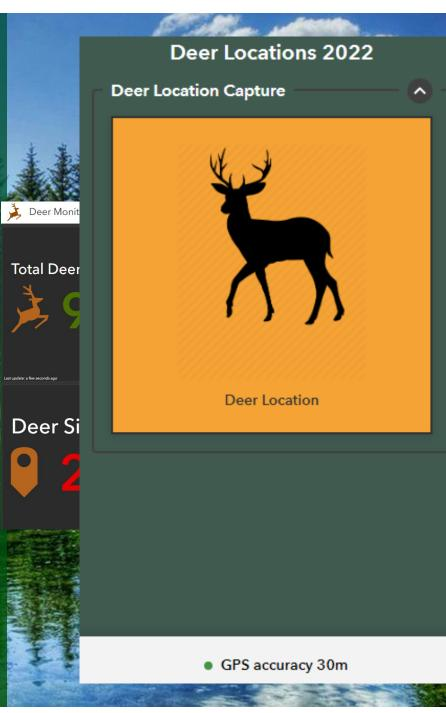
THE PAPER LOGYEARS

- 2016-2017 flights-data captured by Geo Tracker application
- Pre-printed sheets of site numbers 1-200 to tally deer
- App operator collected point when deer called out, joined to tally sheet

,	24641		
START: 10.11			
SITE 8 NAME: START: STOP:	10.24	DEER TALLY	PVC. PART
SITE 9 NAME: START: STOP:	10.72	DEER TALLY	
SITE 10 NAME: START: STOP:	10:24 JL	DEER TALLY	
SITE 11 NAME: START: STOP:	10:Fe }	DEER TALLY	
SITE 12 NAME: START: STOP:	1027	DEER TALLY	
		29	

MOVING TO ESRI COLLECTOR AND QUICK CAPTURE

2018-2019 flights used Collector
Rudimentary dashboard trials in 2019
No flight in 2020 due to you know what
2021-2022 flights-Quick Capture and the Big Button™



FINAL DEER TOTALS

Survey Date	Farmington Hills and Farmington Area	Southfield	Total Deer
2016	304	N/A	304
2017	425	N/A	425
2018	602	277	879
2019	370	279	64.9
2021	729	869	1,598
2022	528	447	975

MAPS AND DATA PRODUCTS


IMAGIN 2022

300

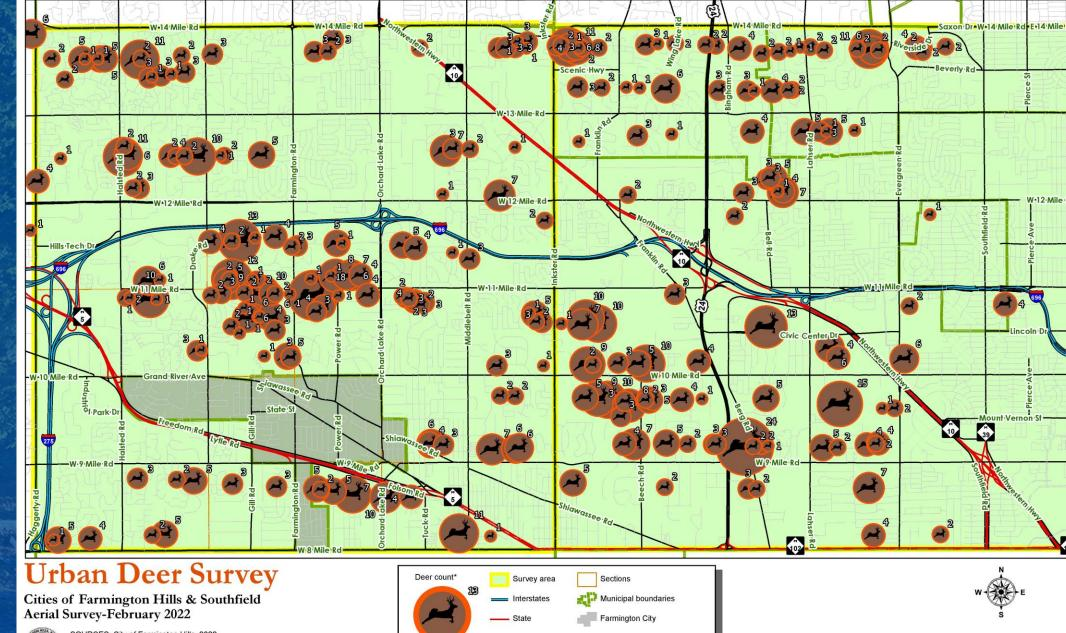
DISPLAYING THE DEER DATA DELUGE

- Best mapping types to communicate and visualize counts
- Graduated symbols, choropleth mapping
- Density per square mile-DNR threshold
- Rivers and wooded corridors to show routes





GRADUATED SYMBOLS



IMAGIN 2022

SOURCES: City of Farmington Hills, 2022 Department of Special Services, 2022 Deer Survey Conducted: 2/14/2022

— Major roads

FARMINGTON K

CHOROPLETH AND DENSITY MAPPING

IMAGIN 2022



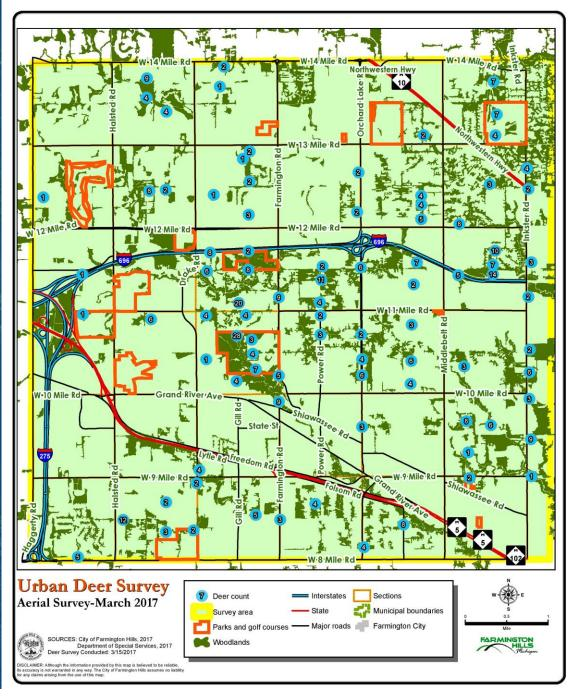
Cities of Farmington Hills & Southfield Aerial Survey-February 2022

SOURCES: City of Farmington Hills, 2022 Department of Special Services, 2022 Deer Survey Conducted: 2/14/2022

Deer per 48 square mile

FARMINGTON

WOODLAND AND WATER CORRIDORS






FUTURE DIRECTIONS FOR DEER SURVEYS AND MANAGEMENT

DIVULGING THE DEER DATA

 Presentation on annual deer surveys-Farmington Hills Council, July 2021
 Joint DNR/Farmington Hills public presentation-September 2021: (https://bit.ly/FHDeerPresentation)

 Deer Management page for residents: https://www.fhgov.com/departments-services/residentinformation/deer-management)

Presenting the info at conferences and on website for first time



MANAGEMENT DECISIONS

 Regional approach to deer management
 Council approved resolution on August 9, 2021 for a "collaborative regional solution for the health and safety of its citizens, their property and the deer herd in Oakland County."

 City of Southfield passed similar resolution on September 27, 2021

Aerial deer surveys set to continue



QUESTIONS? THANK YOU!

Contact Info

Email mmalone@fhgov.com